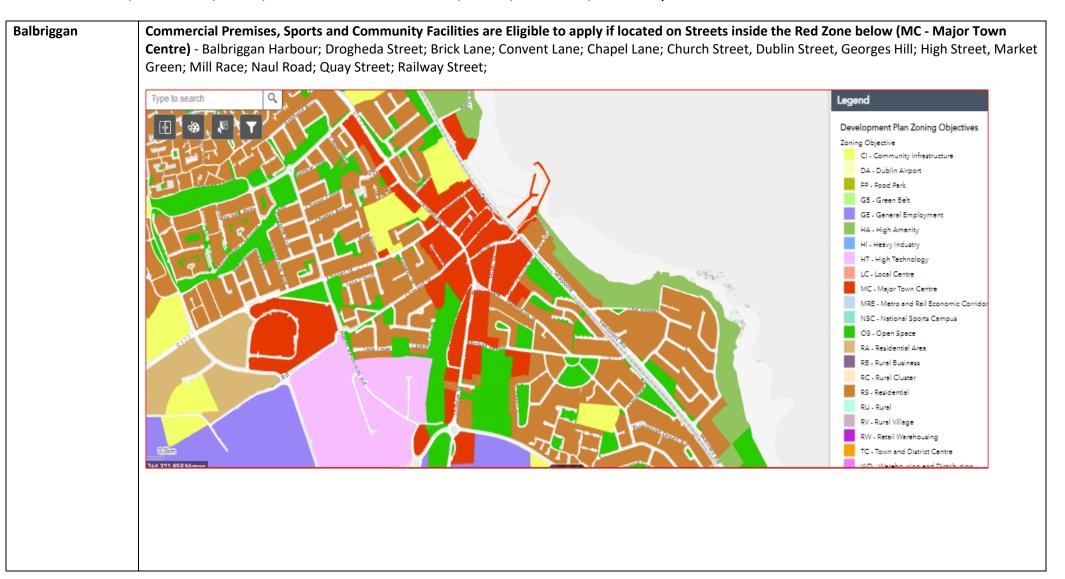
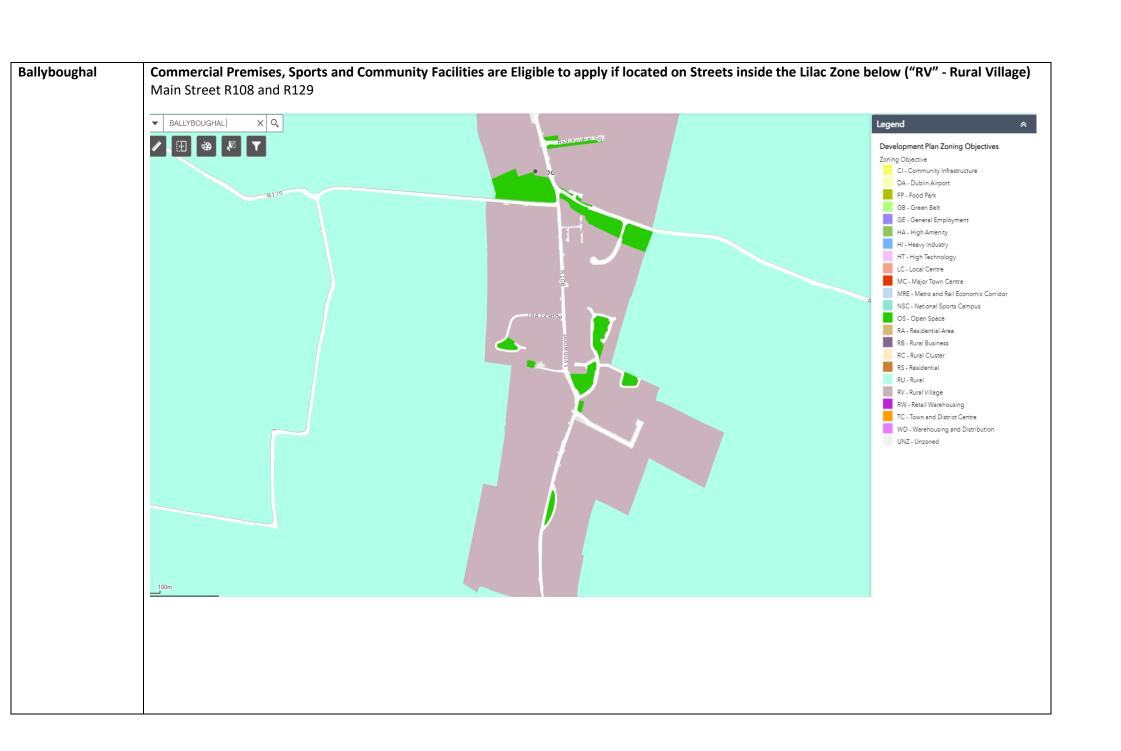
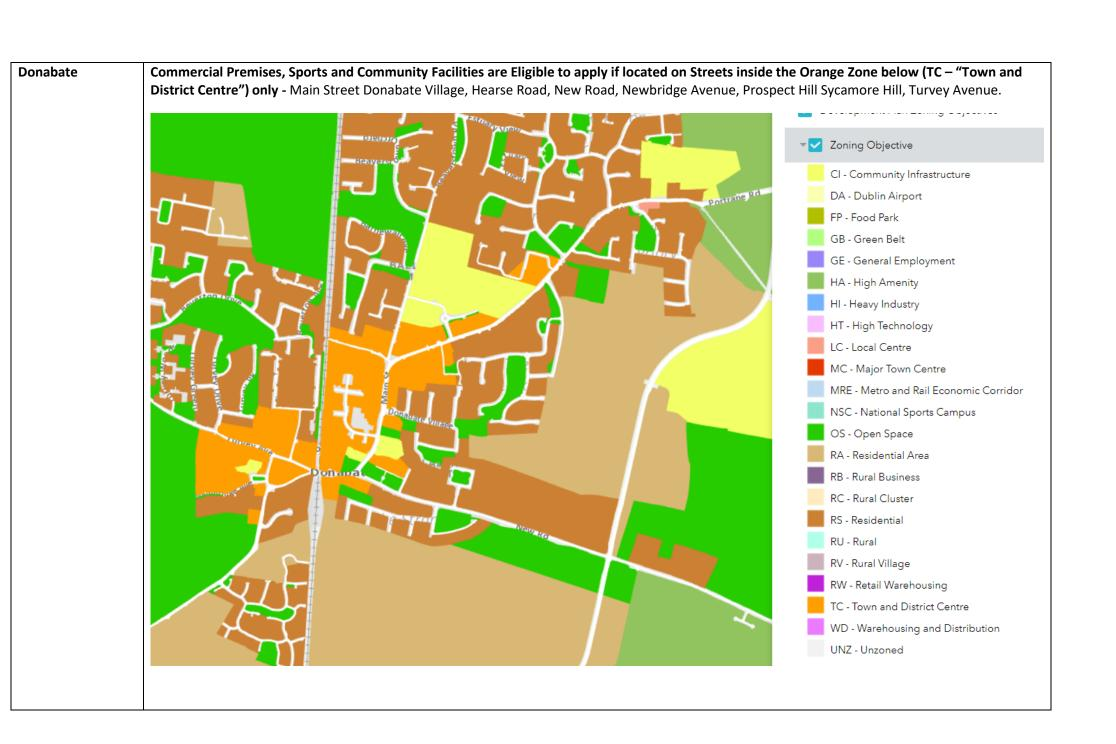
Appendix 1: Balbriggan Swords Operational Area-(Balbriggan, Ballyboughal, Donabate, Garristown, Loughshinny, Lusk, Oldtown, Naul, Portrane Rowlestown, Rush, Skerries, Swords)

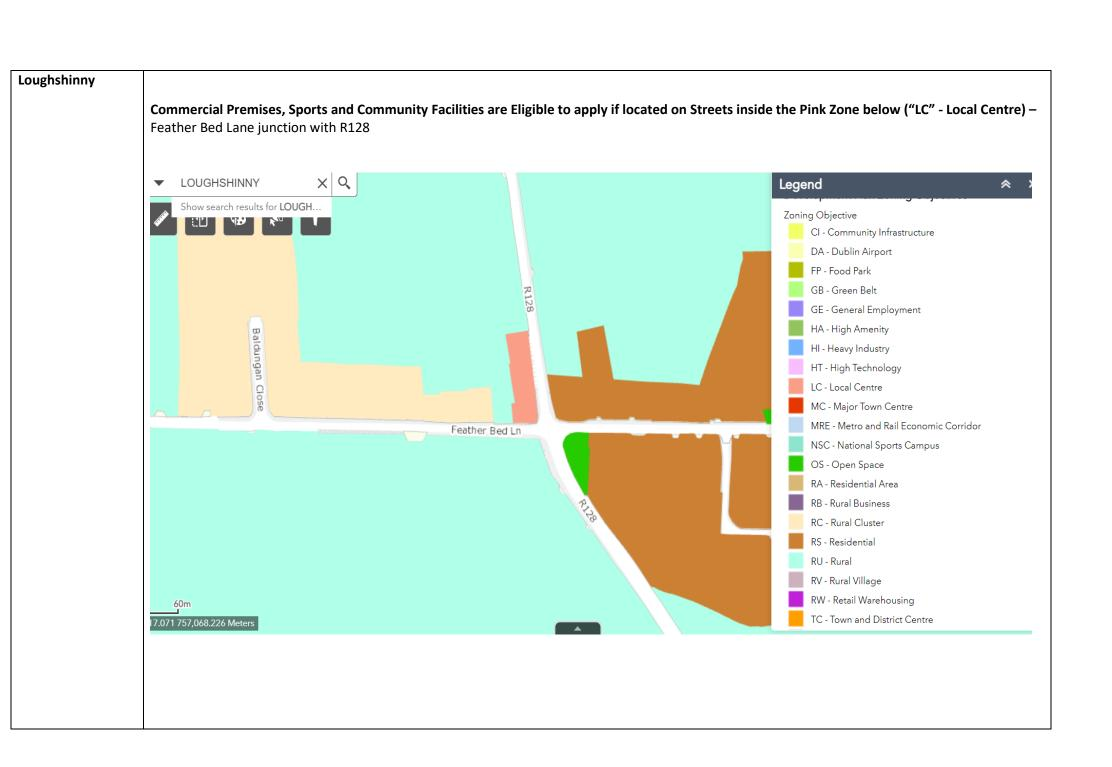


Balrothery Commercial Premises, Sports and Community Facilities are Eligible to apply if located on Streets inside the Orange Zone below (TC - "Town and District Centre") only - Main Street, Old Coach Road XQ ▼ balrothery Legend Show search results for balroth... Development Plan Zoning Objectives Zoning Objective CI - Community Infrastructure DA - Dublin Airport FP - Food Park GB - Green Belt GE - General Employment HA - High Amenity HI - Heavy Industry HT - High Technology LC - Local Centre MC - Major Town Centre MRE - Metro and Rail Economic Corridor NSC - National Sports Campus OS - Open Space RA - Residential Area RB - Rural Business RC - Rural Cluster RS - Residential RU - Rural RV - Rural Village RW - Retail Warehousing TC - Town and District Centre WD - Warehousing and Distribution UNZ - Unzoned



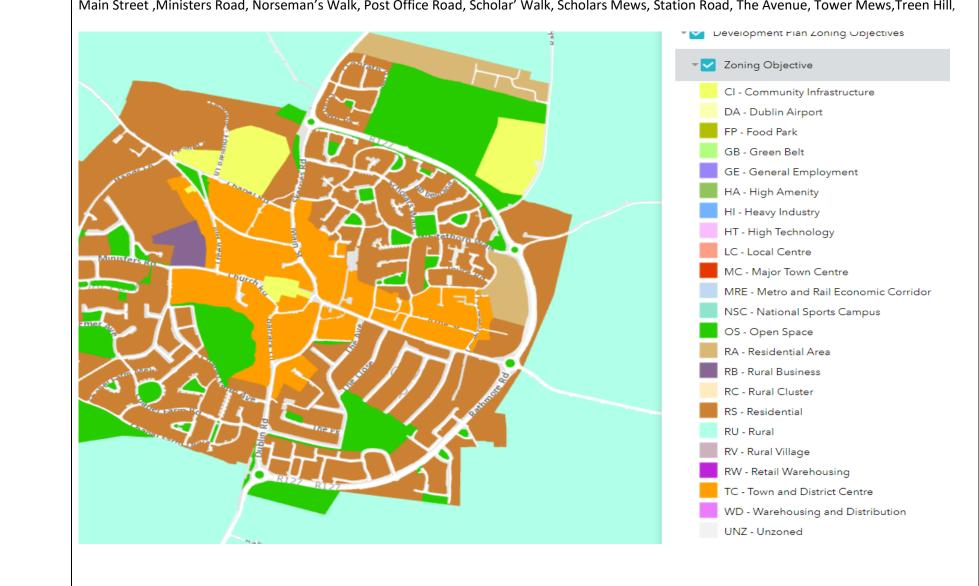


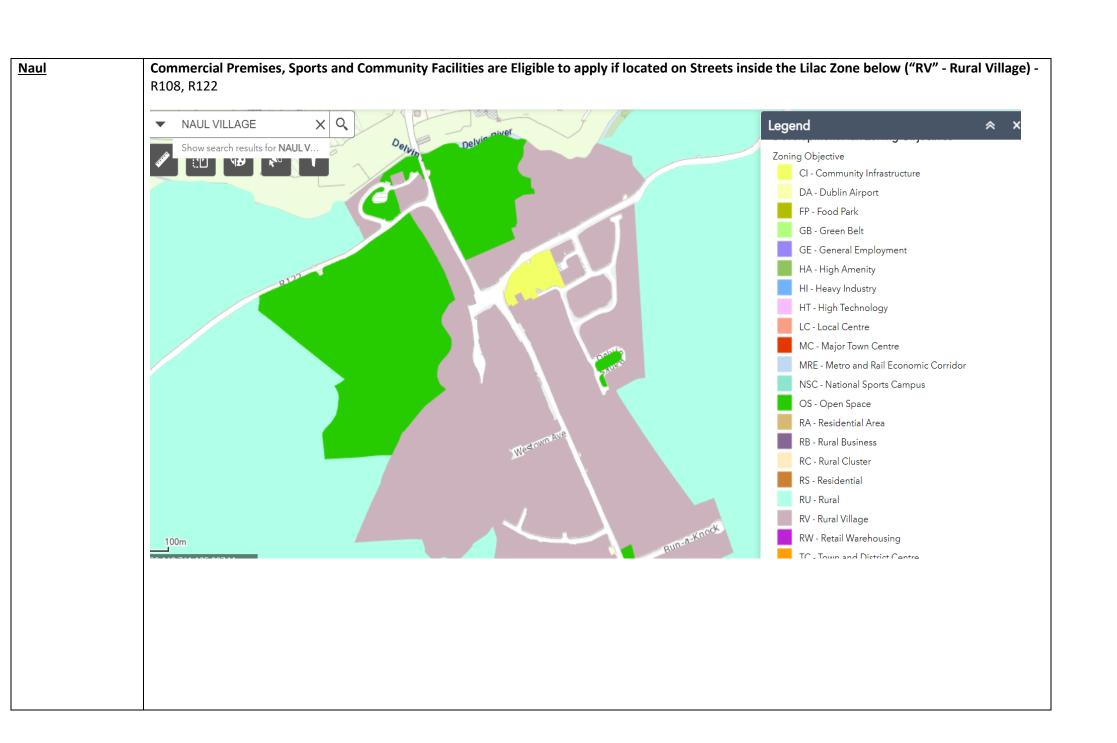
Garristown Commercial Premises, Sports and Community Facilities are Eligible to apply if located on Streets inside the Lilac Zone below ("RV" - Rural Village) -R130 X Q garristown Legend **≈** Show search results for garristo... Zoning Objective CI - Community Infrastructure DA - Dublin Airport FP - Food Park GB - Green Belt GE - General Employment HA - High Amenity HI - Heavy Industry HT - High Technology LC - Local Centre MC - Major Town Centre MRE - Metro and Rail Economic Corridor NSC - National Sports Campus OS - Open Space RA - Residential Area RB - Rural Business RC - Rural Cluster RS - Residential RU - Rural RV - Rural Village RW - Retail Warehousing 0.3km TC - Town and District Centre 20.105 758,971.771 Meters

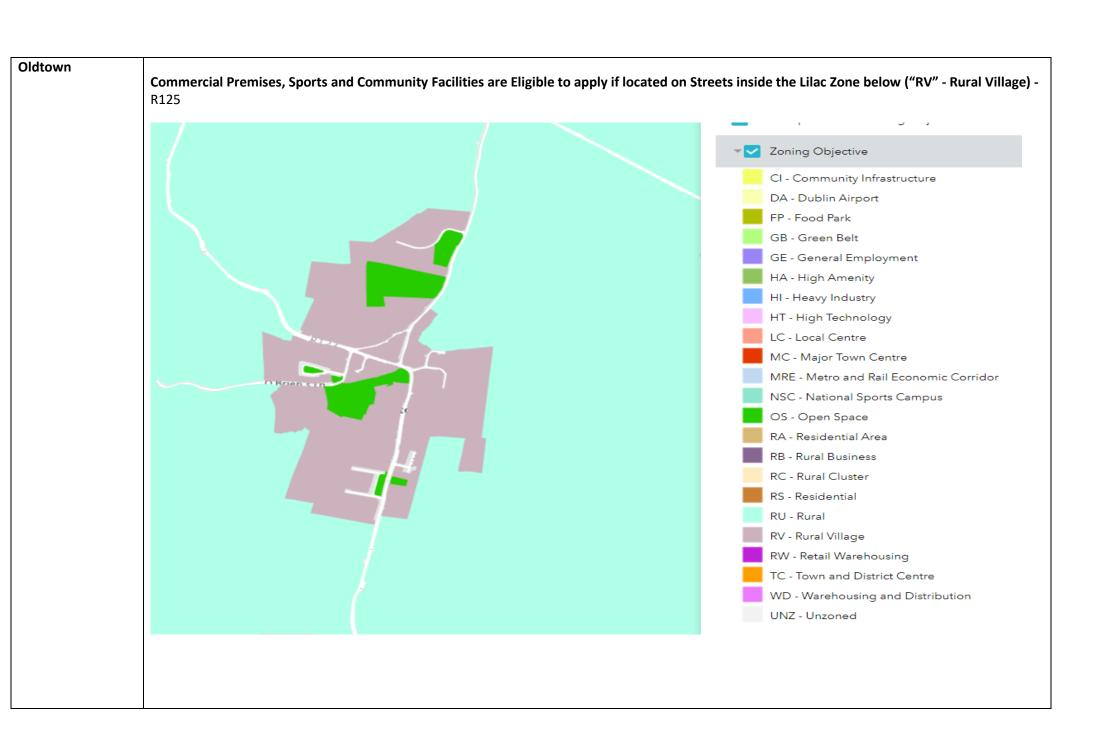


Lusk

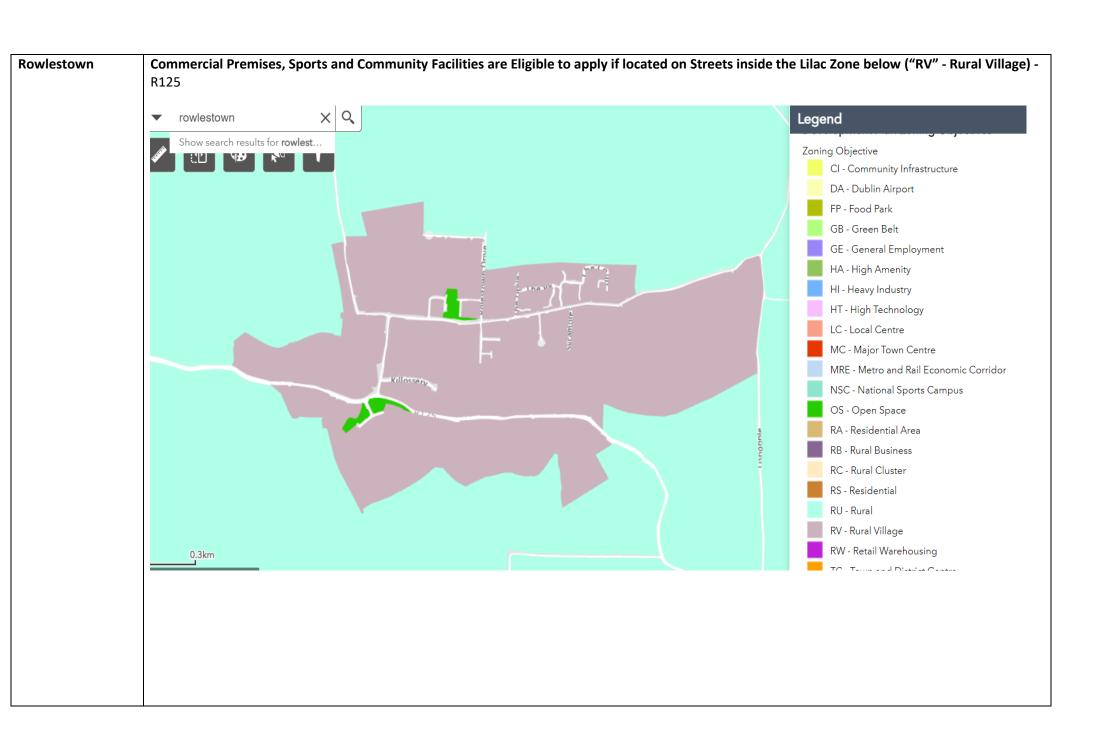
Commercial Premises, Sports and Community Facilities are Eligible to apply if located on Streets inside the Orange Zone below (TC – "Town and District Centre") - Ashe Street, Barrack Lane, Burgage Court, Chapel Road, Church Road, Dublin Road, Fern Hill, Finnegan's Walk, Loughcommon Lane, Main Street, Ministers Road, Norseman's Walk, Post Office Road, Scholar' Walk, Scholars Mews, Station Road, The Avenue, Tower Mews, Treen Hill,





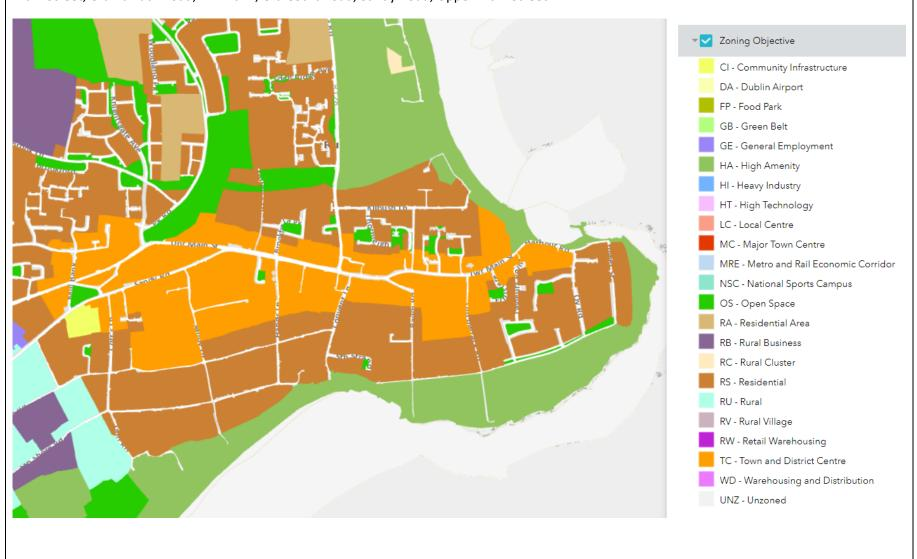






Rush

Commercial Premises, Sports and Community Facilities are Eligible to apply if located on Streets inside the Orange Zone below (TC – "Town and District Centre") - Barrack Lane, Bawn Road, Bollum Lane, Chapel Green, Cooper's Lane, Corr's Lane, Convent Lane, Harbour Road, Hand's Lane, Lower Main Street, Old Barrack Road, Mill Bank, Old Court Road, Sandy Road, Upper Main Street-



Skerries

Commercial Premises, Sports and Community Facilities are Eligible to apply if located on Streets inside the Orange Zone below (TC – "Town and District Centre") - Balbriggan Street, Church Street, Callaghan's Lane, Convent Lane, Fair's Lane, Heeney's Lane, Little Strand Street, New Street, Pump Lane, Thomas Hand Street, Quay Street, , The Brock, , The Cross, The Rope Walk ,The Square ,The Stable Yard, Strand Street, South Strand

